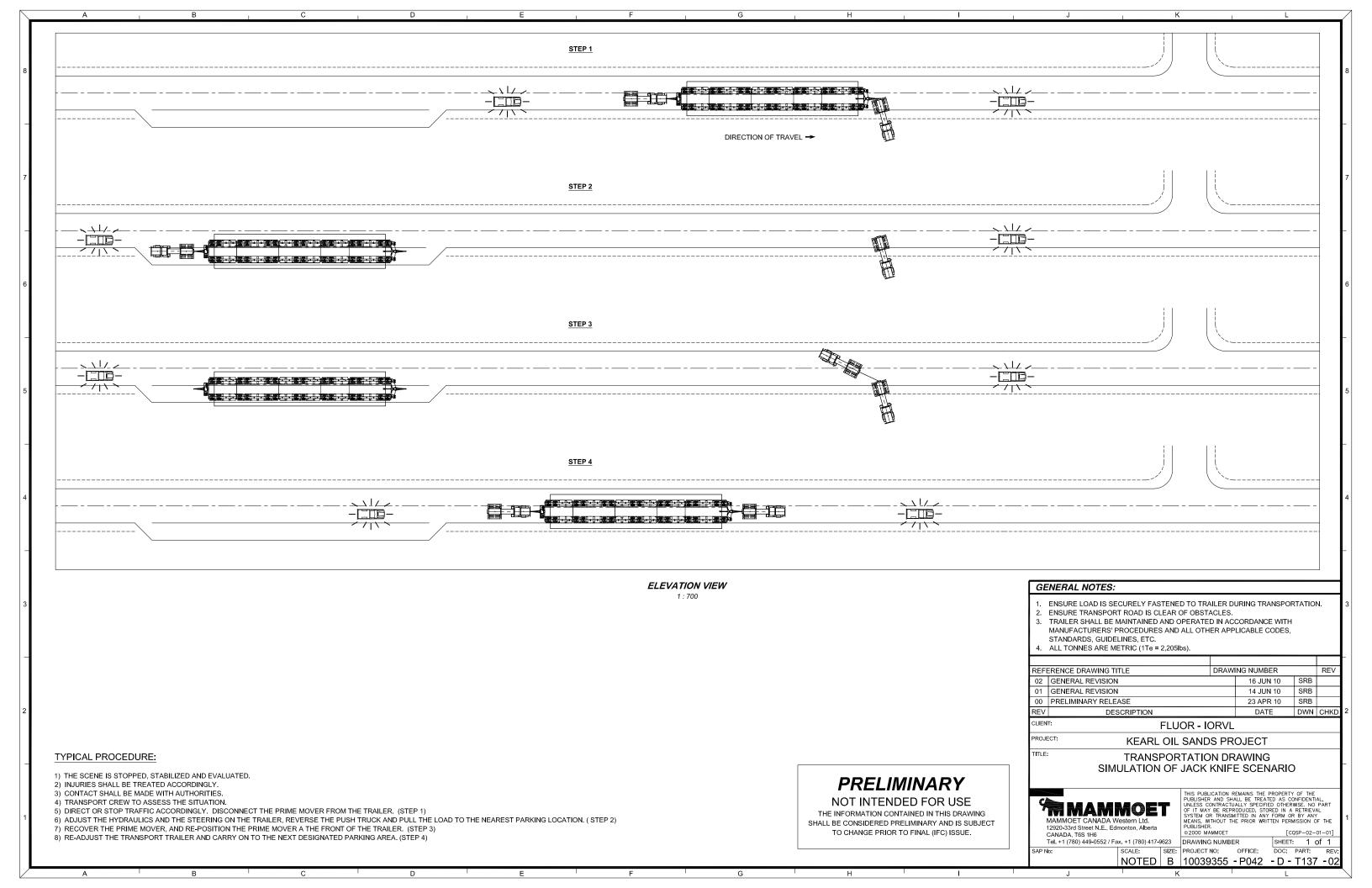


APPENDIX 1 – Table of Contents – Transportation Drawing





APPENDIX 1 – Table of Contents – Route Maps

Appendix 1 is a collection of the route maps throughout the document and is intended as a quick reference for module transport routing through the state of Montana.

Legend: P Parking Location

Green Balloons Existing Turnouts
Pink Balloons New Turnouts

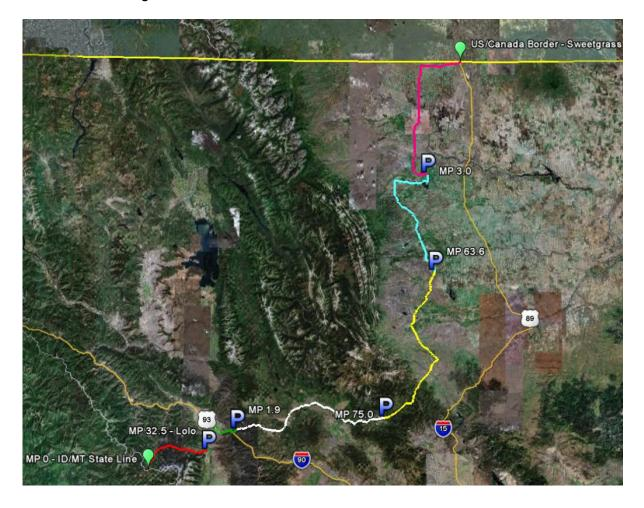
Blue Balloons Turnouts Require Modifications

Yellow Pins Rail Crossing
Red Pins Bridge Location

Note: Maps shown in order of travel.

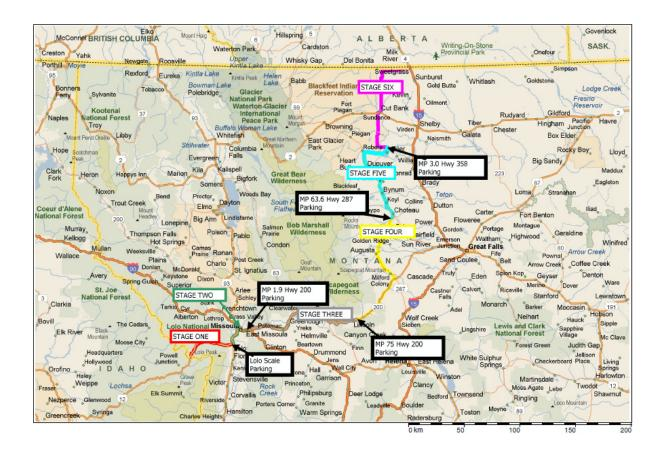
1

Overall Satellite Image

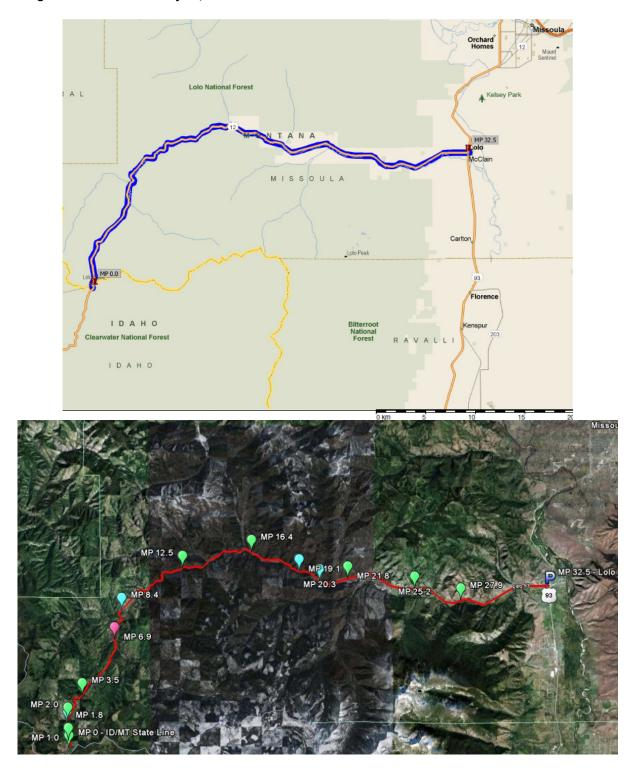




Overall Map

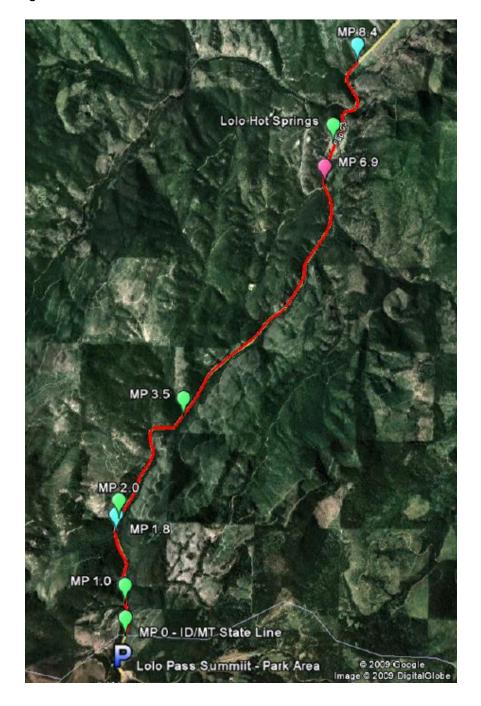


Stage One - Lolo Pass Hwy 12, MP 0.0 to Lolo Scale MP 32.5

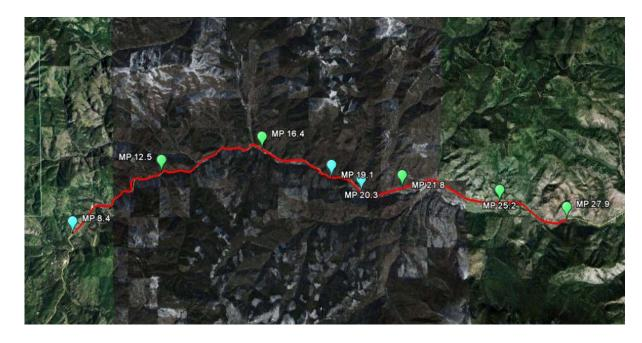




Stage One - Segment 1



Stage One - Segment 2

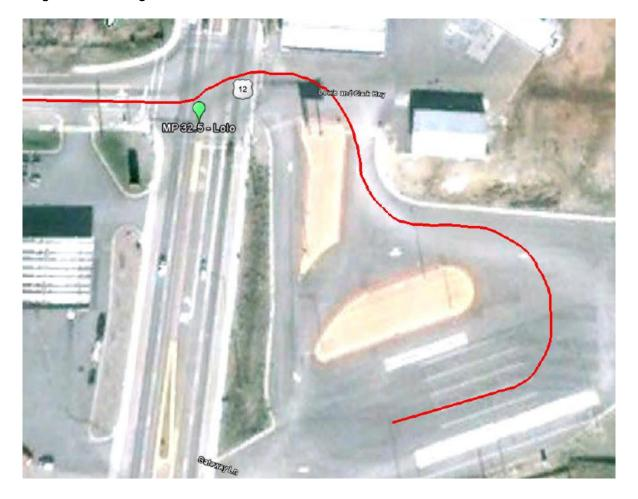


Stage One - Segment 3





Stage One - Entering Lolo Scale



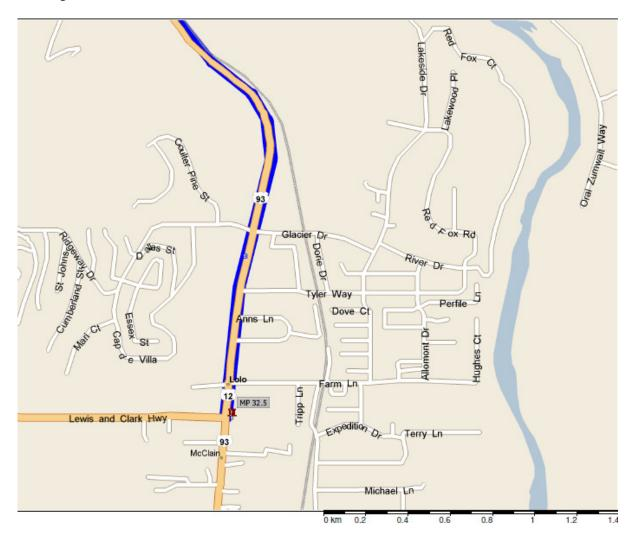
Stage Two – Overall Map – MP 83.4 Hwy 93 (Lolo, MT) to MP 1.9 Hwy 200(through Missoula)



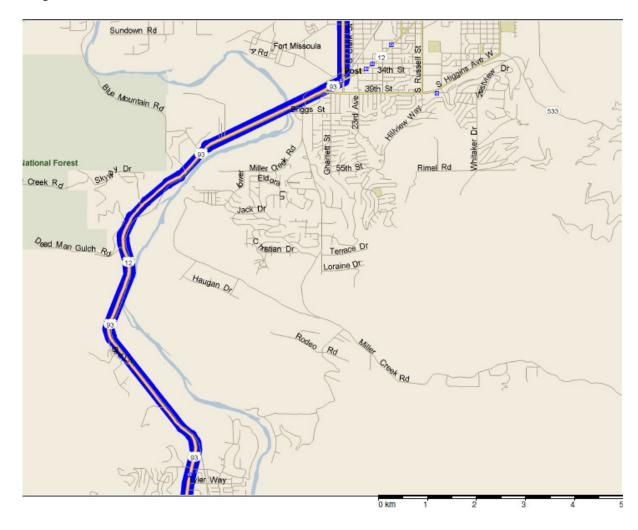
Stage Two - Travel Path Leaving Lolo Scale



Stage Two - Lolo to Missoula



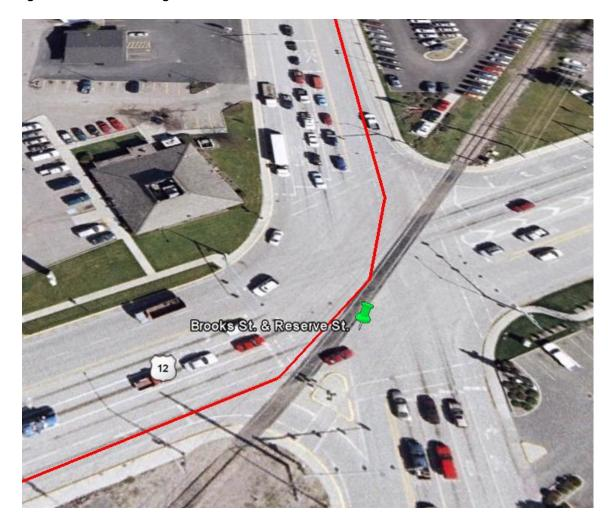
Stage Two - Lolo to Missoula on US 93




Stage Two - Map of Missoula



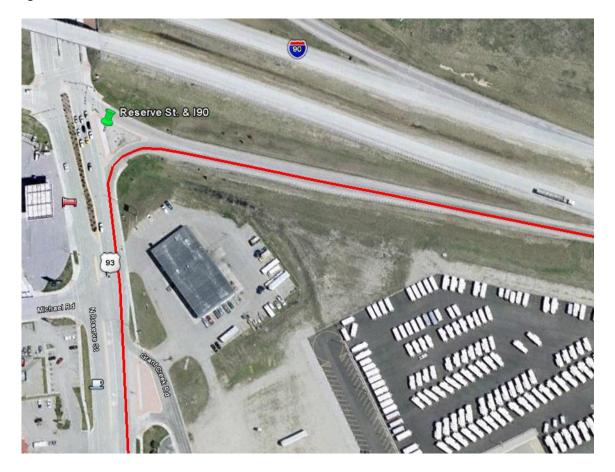
Stage Two – Route Turning onto Reserve Street



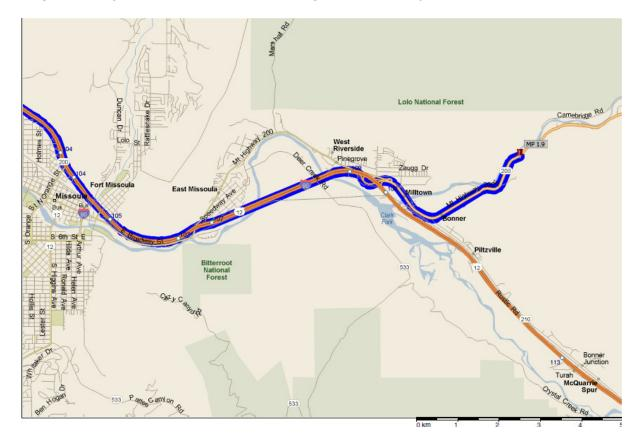
Stage Two - Route Around Coeur d'Alene/Butte Sign Board



Stage Two - Route onto I-90 from Reserve Street



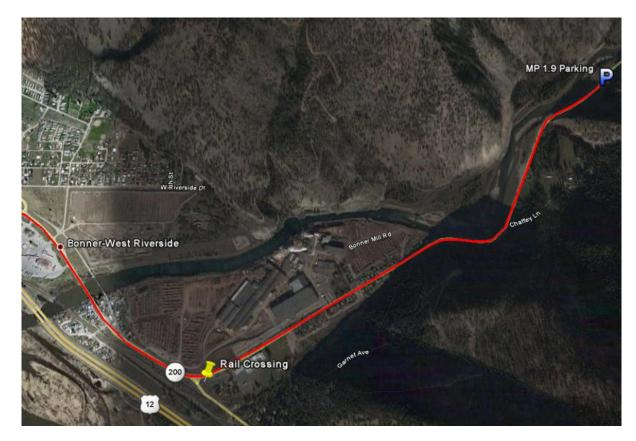
Stage Two - Map of Missoula to Bonner – (Parking at MP 1.9 on Hwy 200)



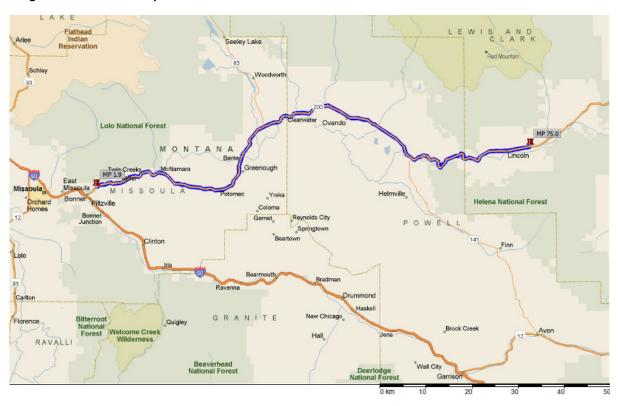
Stage Two - Route to Exit I-90 onto Hwy 200



Stage Two – Route to Parking Location at MP 1.9 on Hwy 200



Stage Three - Overall Map



Stage Three - Overall Satellite Image/Map



Stage Three - Segment 26



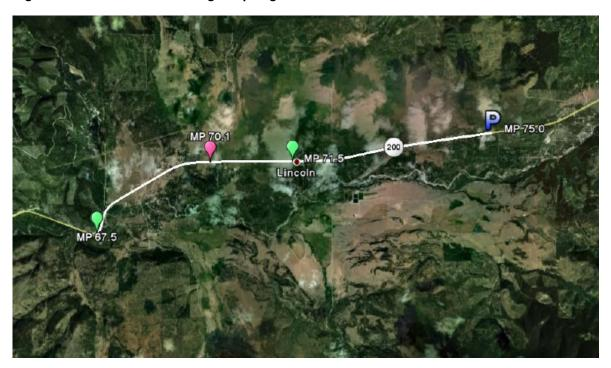
Stage Three - Overall Satellite Image/Map of Segment 26



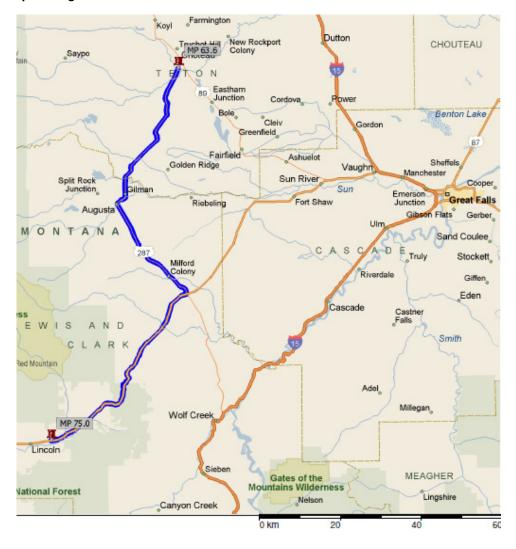
Stage Three - Map of Segment 27



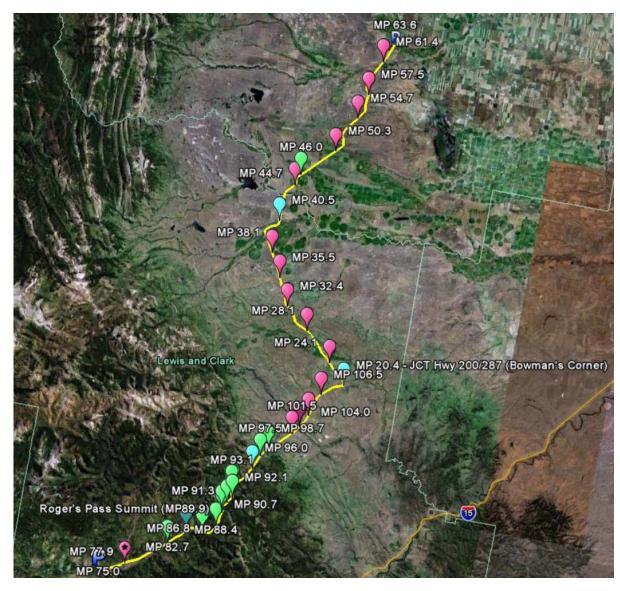
Stage Three - Overall Satellite Image/Map Segment 27



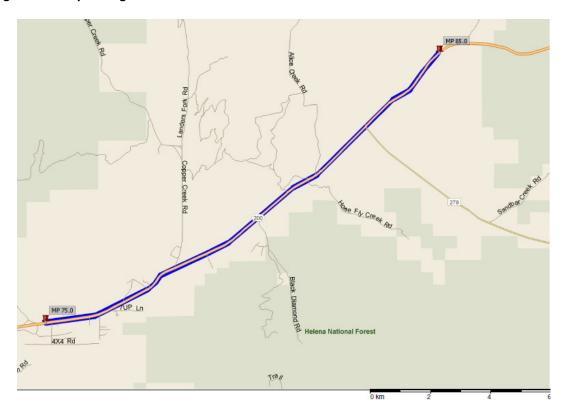
Overall Map of Stage Four



Overall Satellite Image/Map of Stage Four



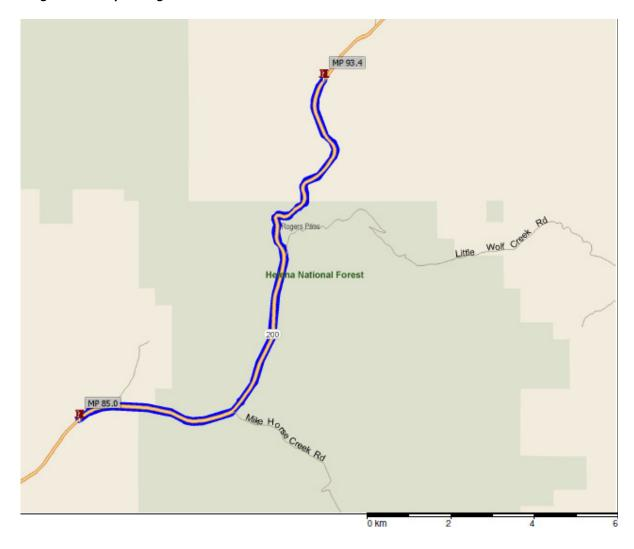
Stage Four - Map of Segment 28



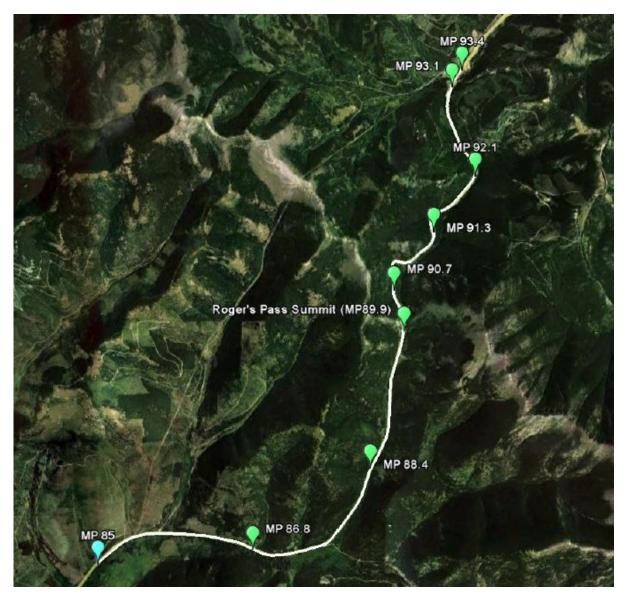
Stage Four - Overall Satellite Image/Map Segment 28



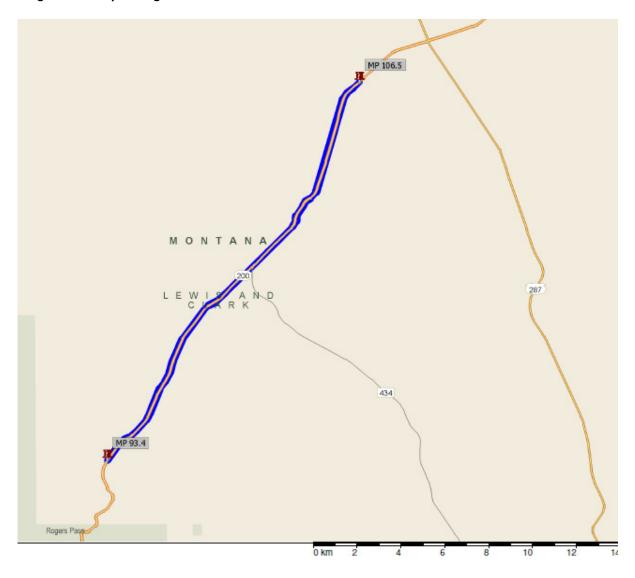
Stage Four - Map of Segment 29



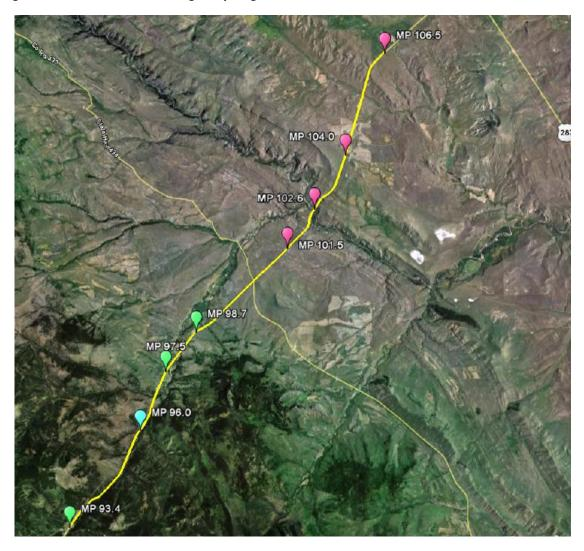
Stage Four - Overall Satellite Image/Map Segment 29



Stage Four - Map of Segment 30

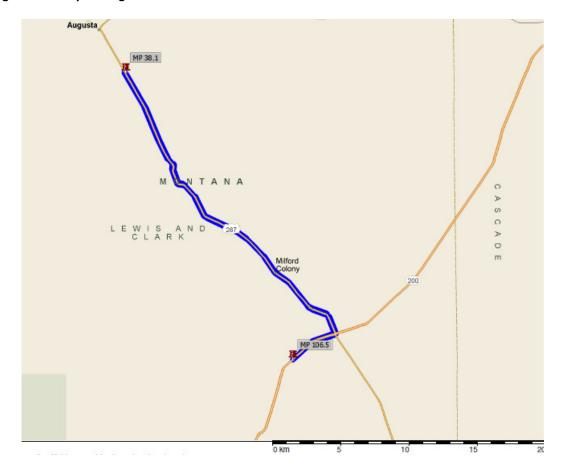


Stage Four - Overall Satellite Image/Map Segment 30






Stage Four - Map of Segment 31



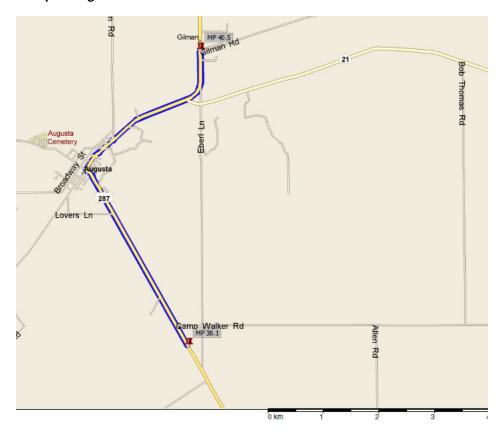
Stage Four - Overall Satellite Image/Map of Segment 31



Stage Four - Overall Satellite Image/Map at Junction of Hwy 200/287



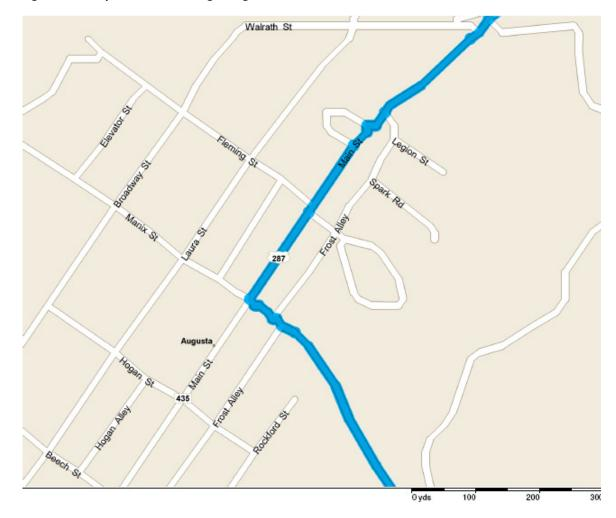
Stage Four - Map of Segment 32



Overall Satellite Image/Map of Segment 32



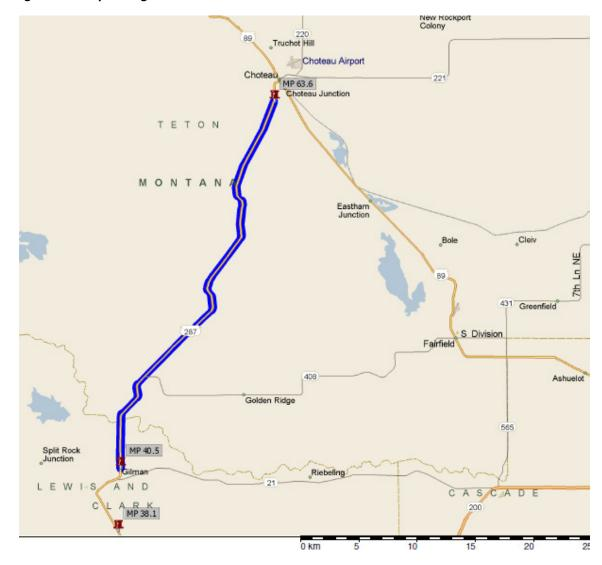
Stage Four - Map of Route Through Augusta



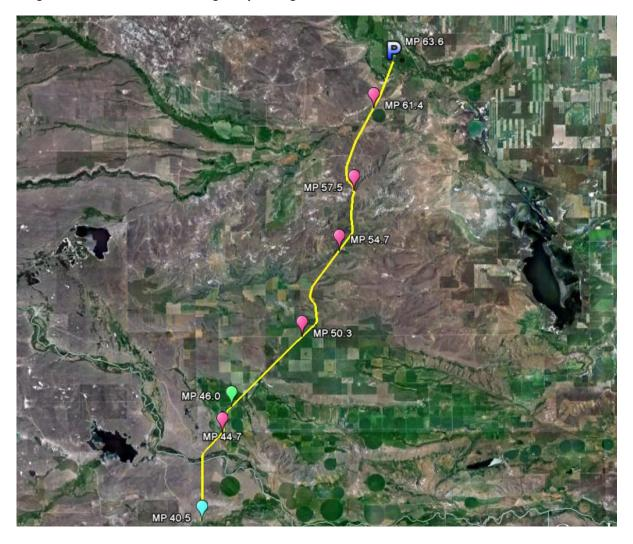
Stage Four - Overall Satellite Image/Map of Route through Augusta



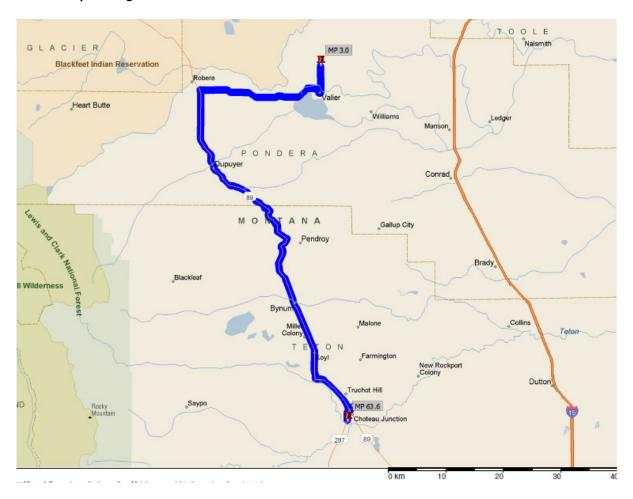
Stage Four - Map of Segment 33



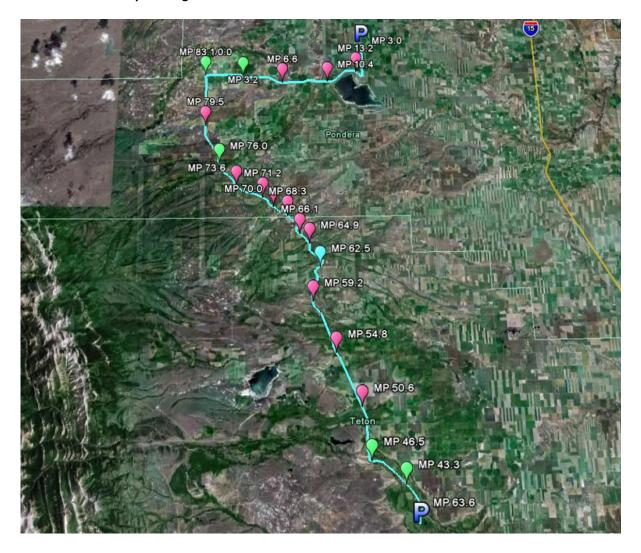
Stage Four - Overall Satellite Image/Map of Segment 33



Overall Map of Stage Five

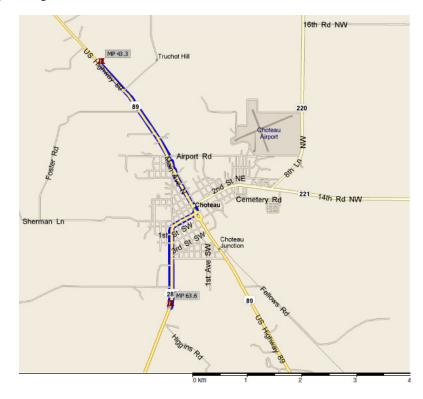


Overall Satellite/Map of Stage Five





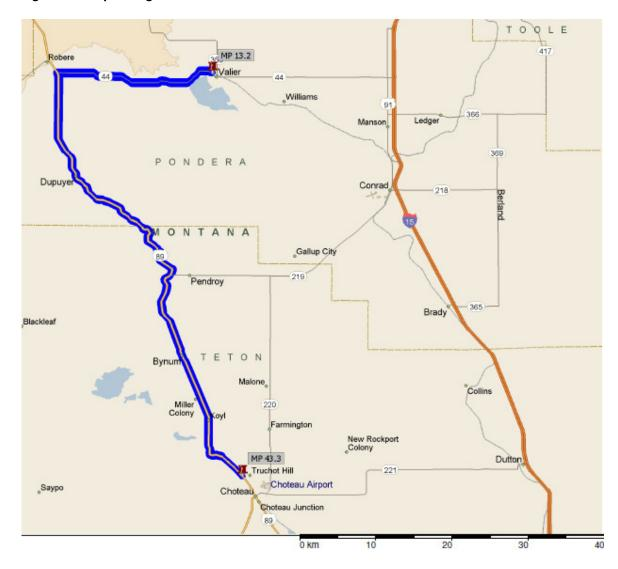
Stage Five Map of Segment 34





Stage Five - Satellite Image/Map Through Choteau

Stage Five - Map of Segment 35



Stage Five - Overall Satellite Image/Map of Segment 35

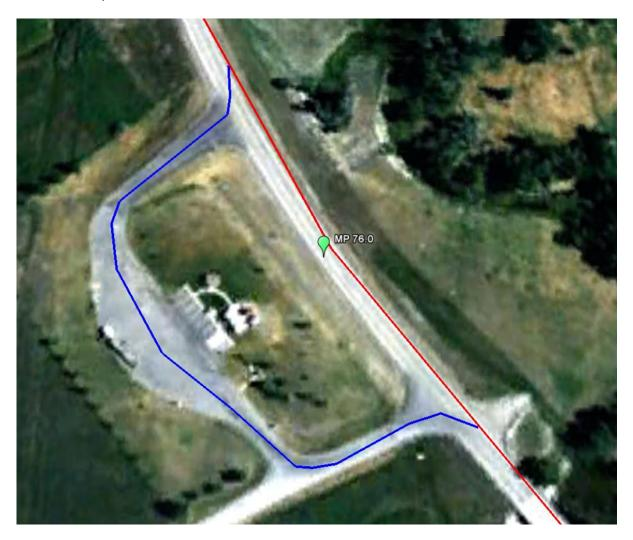




Stage Four - Traffic Detour at MP 76.0 Hwy 89

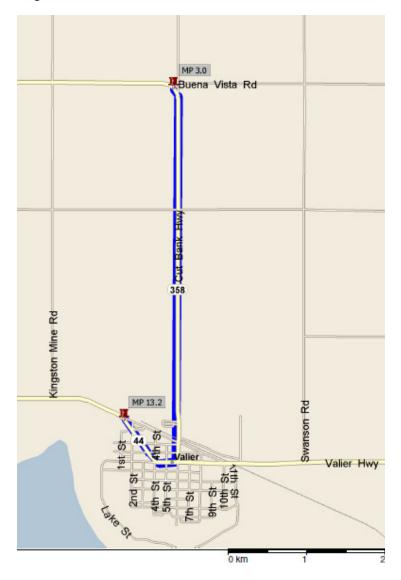
= Traffic Detour = Load Path (parked at MP 76.0 for Detour)

Pilot cars to stop and direct traffic at each end of rest area

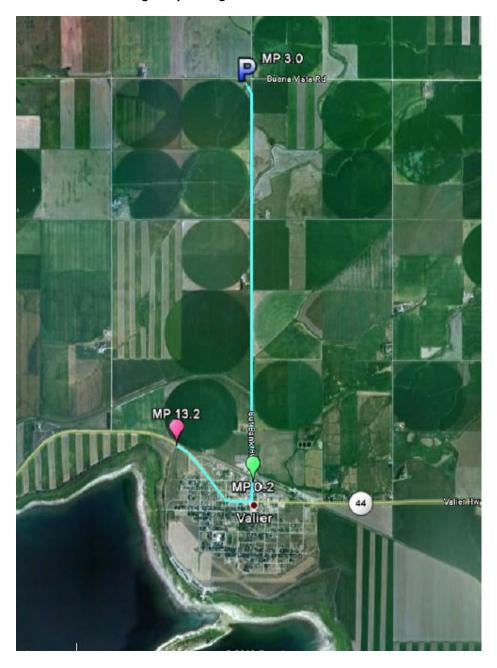




Stage Five - Map of Segment 36



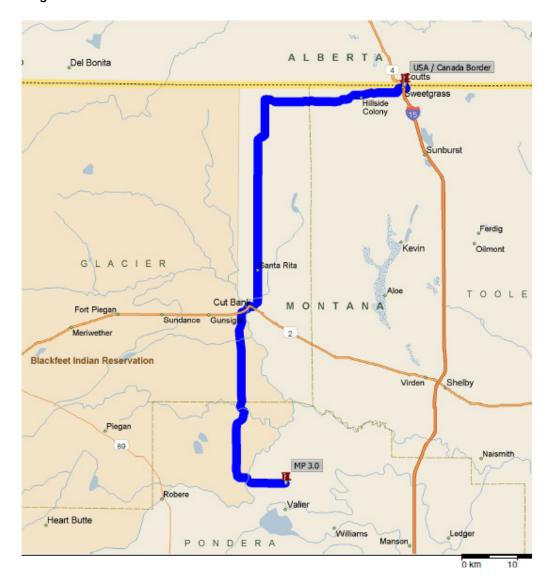
Stage Five - Overall Satellite Image/Map of Segment 36



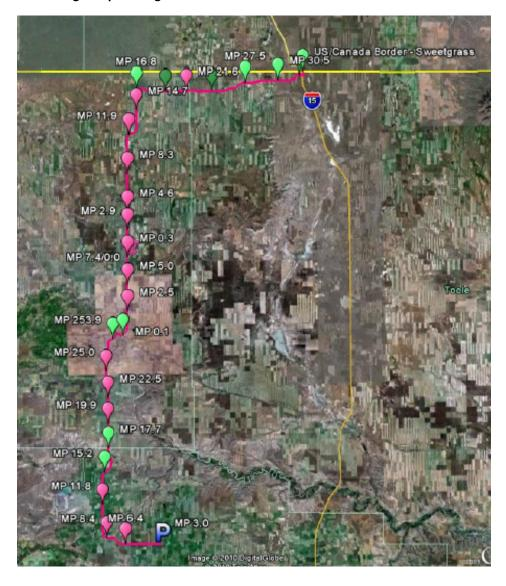
Stage Five - Satellite Image/Map of Route Through Valier



Map of Stage 6



Overall Satellite Image/Map of Stage 6



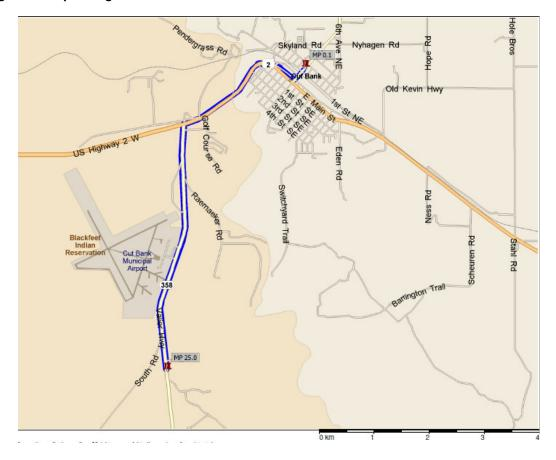
Stage Six - Map of Segment 37



Stage Six - Overall Satellite Image/map of Segment 37



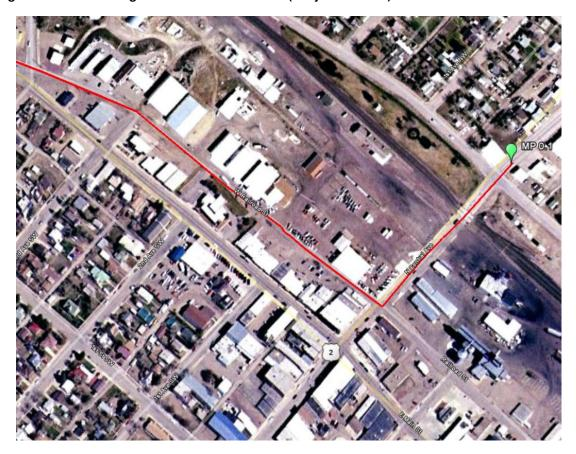
Stage Six - Map of Segment 38



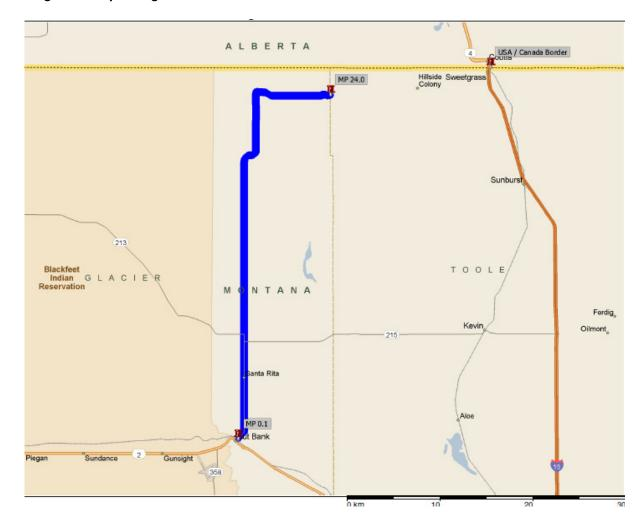
Stage Six - Overall Satellite Image/Map of Segment 38



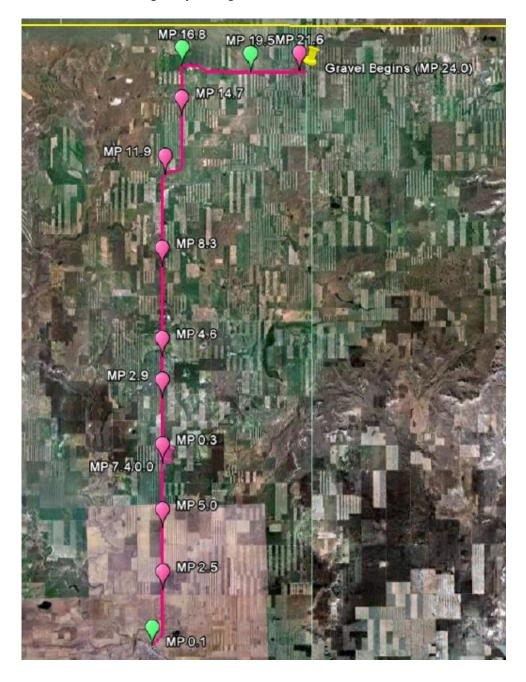
Stage Six - Satellite Image of Downtown Cut Bank (Chrysler Corner)



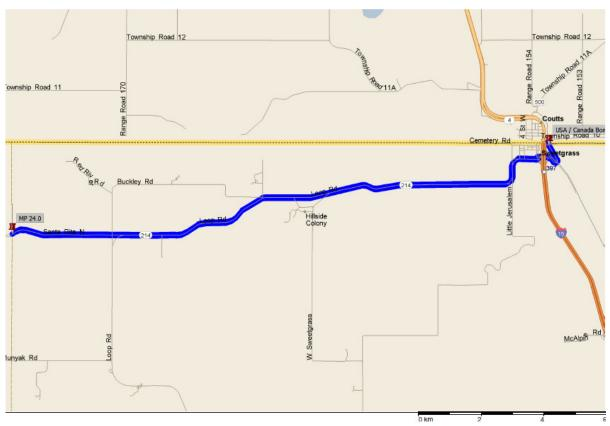
Stage Six - Map of Segment 39



Stage Six - Overall Satellite Image/Map of Segment 39



Stage Six - Map of Segment 40



Stage Six - Overall Satellite Image/Map of Segment 40



Stage Six - Satellite Image of Route Through Sweetgrass to Border Crossing

